Angola, IN 46703 to collect your prize! Passport at 31/5. Wayne Street, Suite 1A, 7. Drop off your completed GeoTrail on your Soil Science GeoTrail Passport. 6. Complete all the crayon or pencil rubbings Science GeoTrail Cache" #1 through #12). (each is named "Steuben County Soil all 12 caches on the GeoTrail Passport 5. Record your find on geocaching.com. Find the outside of the cache.) exploring. (The cache etching is located on corresponding to the township you are Geotrail Passport in the square 4. Make a crayon or pencil rubbing on your GeoTrail Cache #1" to find your first cache. 3. Search for "Steuben County Soil Science smartphone or grab a GPS device. 2. Download the Geocaching® app for your www.geocaching.com. 1. Get a free account at

YAJ9 OT WOH

SOIL SCIENCE GEOTRAIL PASSPORT

TERMS & CONDITIONS

Prizes for completion of the Steuben County Soil Science GeoTrail Passport are awarded on a first-come, first-served basis, while supplies last. You must present your completed passport to receive your prize at:

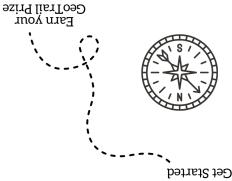
Purdue Extension--Steuben County 317 S. Wayne St., Suite 1A Angola, IN 46703

Participants assume all risks in seeking geocaches. Purdue Cooperative Extension of Steuben County reserves the right to limit or revoke this offer at any time.

Additional terms and conditions may apply.

www.steubenswcd.org mww.extension.purdue.edu/steuben





STEUBEN COUNTY! LET'S GEOCACHE



The Indiana 4-H Youth Development mission is to provide real-life educational opportunities that develop young people who positively

impact their community and world. The 4-H program is open to youth in grades K-12, providing a variety of subject areas and opportunities for participants. Interested in joining or volunteering? Contact the Steuben County Purdue Extension Office by calling 260-668-1000 Ext. 1400.



It is the mission of the Steuben County Soil & Water Conservation District (SWCD) conservation district to provide leadership and

assistance in the proper use and management of soil, water, and related natural resources in Steuben County. For more information, call 260-665-3211 Ext. 3.

This project is sponsored in part by Purdue Cooperative Extension of Steuben County, the Steuben County 4-H Program, the Steuben County Soil and Water Conservation District, and the Everett Outdoor Preservation Fund.



resource at each stop! appreciation for this precious earth below your feet and gain an location. Learn more about the which you stand at each geocache corresponds to the soil type on combination of each etching everything, and the 2-3 letter The earth gives life to nearly

What's with the rubbings?

JIARTO30 COUNTY SOIL SCIENCE

EXPERIENCE THE STEUBEN

STEUBEN COUNTY SOIL SCIENCE GEOTRAIL SPONSORS

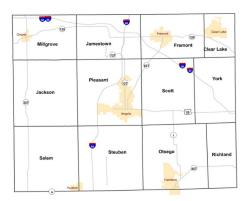






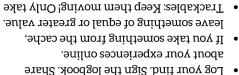
EVERETT OUTDOOR PRESERVATION FUND

SOIL SCIENCE **GEOTRAIL PASSPORT**









it travel from geocache to geocache.

a trackable item if you are willing to help

Log your find. Sign the logbook. Share

confainer exactly as you found it.

 Respect the geocache. Replace the leave any behind.

Clean up litter along the way, and don't

private property.

sug siways get permission before entering governing roads and other public areas,

Obey local laws. Follow regulations

цеть іп а сасће. Mever bury caches. Never leave food

never there.

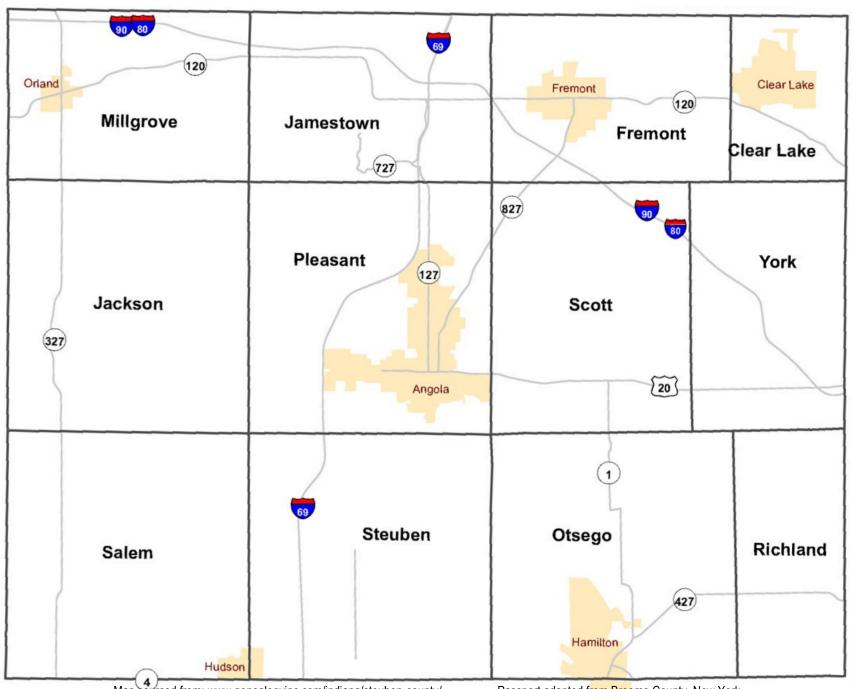
Leave places looking as if seekers were

ımpact.

Find routes that minimize ecological

GEOCACHING ETIQUETTE

LET'S GEOCACHE STEUBEN COUNTY!



Map sourced from: www.genealogyinc.com/indiana/steuben-county/

Passport adapted from Broome County, New York